





Mastering Well Compliance and Website Queries

Samantha Rivera July 2025















Class Synopsis

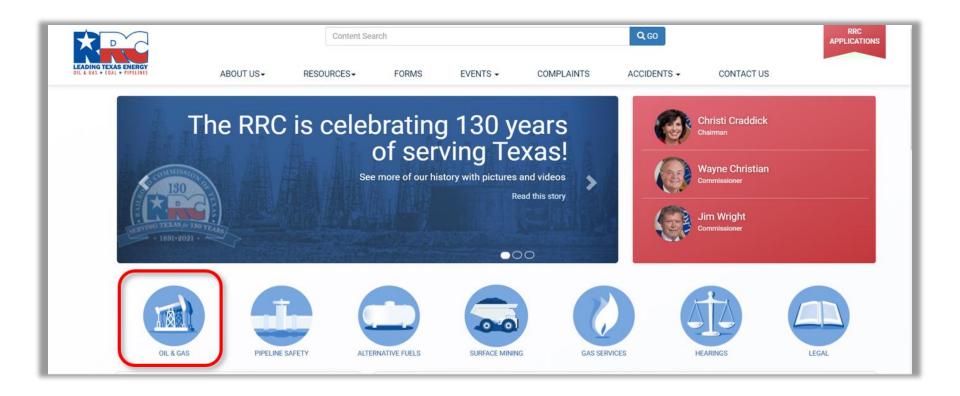


This presentation will summarize the following queries:

- Proration Schedules (Operator, Field, Gatherer, and Purchaser)
- Online Research Queries
 - Completions
 - Field Rules
 - P-4 Gatherer/Purchaser
 - Proration Query (Oil and Gas)
 - Well Status Report (G-10/W-10)
 - Severance

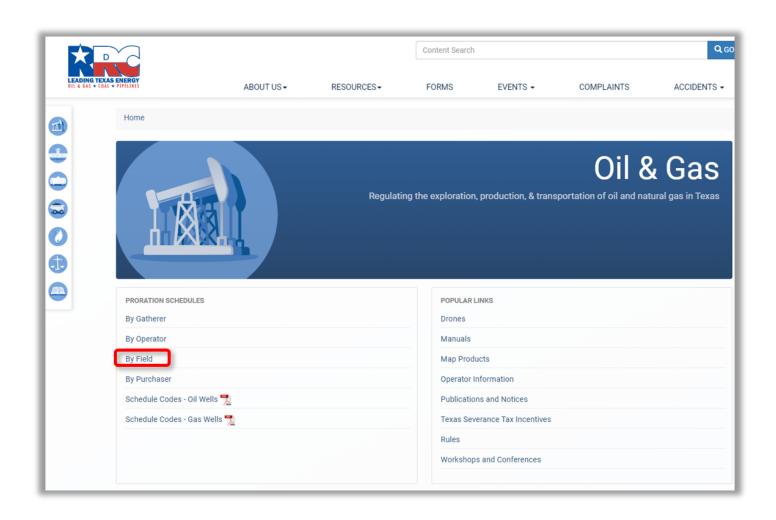
Proration Schedules





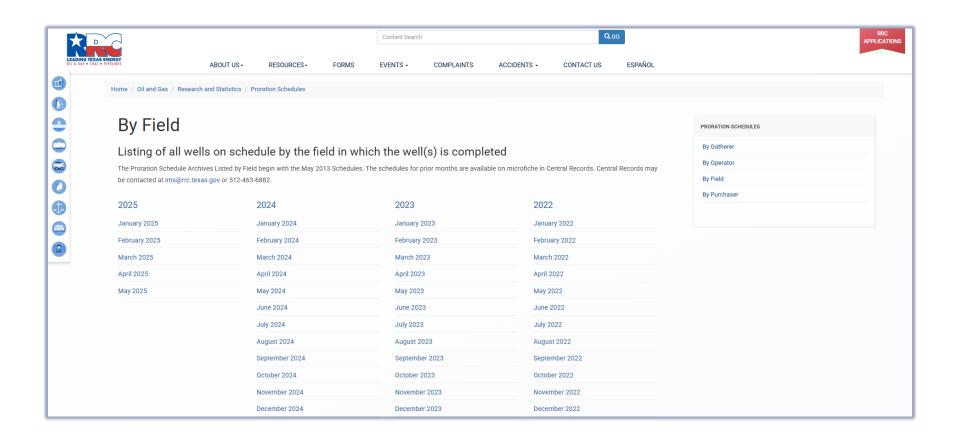
Accessing Schedule by Field





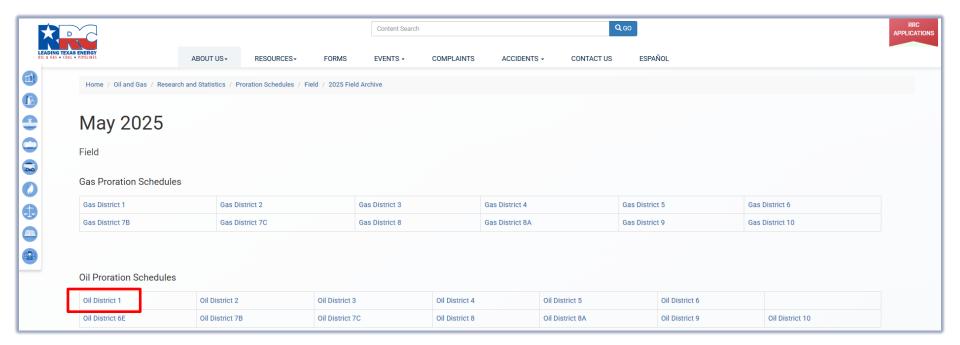
Select Schedule by Field Month





Selecting Schedule District






Proration Schedule by Field



CINDY ANN (AUSTIN CHALK) 18224 500 WILSON CO,ASSOCIATED49-B ,DEPTH- 5897 ,DISC 01161981
බ්බෙන්නෙන්නෙන්නෙන්නෙන්නෙන්නෙන්නෙන්නෙන්නෙ
ANNUAL TESTING (G-10) OCT NOV DEC DUE JAN EFF FEB **
DIAG. 3250 ,CASING. TDWR ,SPAC. 467/0933 ,ACRES 80 ,TOL
FIELD REMARKS: 06-01-1992 OIL WELLS CARRIED UNDER FIELD #18224510 CINDY ANN (AUSTIN CHALK,
OIL)
00-00-0000 MULTI 49-B RULES EFF. 6-1-82
80 ACRE BASE UNIT PER DOCKET NO. 1-78,014 WITH MULTI 49B UP TO
160+10% ACRES
G-10 GAS ALLOW 03-1
IDENT LEASE NAME WELL ACRES DAILY DEL G-1 POTE EFF MO. MCF STATUS GATH COMM @AMT L-AMT 14B
NORDSTRAND ENGINEERING, INC. 612858 P-5 ACTIVE
222604 FLIELLER, JEROME, JR. 1 0.000 P&A-COND ENTPO SHELT 0L
NORTHERN PACIFIC OIL INCORPORATD 614521 P-5 DELQ
·
222595 REED, D. P. 1 160.000 800 4 2 H15 VIOL ENTPO SHELT 10/21 H

Proration Schedule Explained





Schedule Codes





Oil & Gas

Regulating the exploration, production, & transportation of oil and natural gas in Texas

By Operator	
By Field	
By Purchaser	
Schedule Codes - Oil Wells 🃜	
Schedule Codes - Gas Wells 🃆	

POPULAR LINKS	
Manuals	
Map Products	
Operator Information	
Publications and Notices	
Texas Severance Tax Incentives	
Oil & Gas Rules	
Oil & Gas Training	

Oil Well Schedule Codes



	Production Method Codes
Code	Production Method
F	Flowing
Р	Pumping
G	Gas Lift
E	Exception 10,000/Input Ratio
S	Swabbing

	Gas Limit Codes
Code	Description
Х	New field discovery
Net	A net gas limit approved by Commission action (unlimited gas production)

	Oil Allowable Codes
Code	Description
#	Limited to potential test
@	Limited by past 3 months of production
*	Penalized because of high gas to oil ratio exceeding field rules
¢	Limited by water production (East Texas field only)
\$	No Production, 3 consecutive months for lease allowable
N	New field discovery

	NET GOR Codes
Code	Description
0	None
1	Ratio
2	Amount
3	Unlimited

1	Test Exception Codes
Code	Description
0	No
1	Yes

Gas Well Schedule Codes



Key to Symbols, Word Allowables, and Codes Used in Gas Supplements, Stripouts, Schedules, and Ledgers

SYMBOLS

@	Used prior to 11-1-94		WO	Indic
				sche
R	Revised allowable assigned to a gas			recei
	well when the reported production in		OΑ	Abar
	the current production month is in			assig
	excess of the limited (#) allowable and			supp
	cumulative underage but less than top			sche
	allowable and includes revision due to			aban
	prior accumulated overage			zone
N	Administrative Special Allowable]	0Z	Well
	 Well with deliverability, 			cond
	capacity, and six consecutive			with
	months of 100 MCF per day or		Α	A spe
	less.			Com
	Well with deliverability			unde
	capability and six consecutive		0*	Used
	months of 250 MCF per day or			
	less in a prorated field without		L	Used
	special field rules.			
	A well in a prorated field whose		U	Used
	average monthly production			
	during the last six consecutive		0\$	Tem
	months falls below the cutoff			exce
	percentage of the well's top			comp
	allowable averaged over the 6		#	Allow
	month period. Receives			caler
	Special K-2 designation		01	Injec
				,
0	Allowable assigned when the market		С	Well
	for a prorated field was set to zero "0."			orde
	A "0" allowable well can produce in		Х	Allow
	accordance with the balancing			susp
	provision in SWR 31(i)(5).			AOF
S	Indicates a special allowable			
	(monthly) has been granted by			
	Commission action through notice and			
	hearing (priority 2).			

0W	Indicates that the well has been placed on
	schedule with allowable withheld pending
	receipt of additional routine forms.
0A	Abandoned Well. This allowable code is
	assigned by a gas well allowable
	supplement only to remove a well from
	schedule that has been plugged and
	abandoned or worked over to another pay
	zone or reclassed.
0Z	Well not eligible for an allowable. Serious condition exists and must be corrected
	with the Commission.
Α	
Α	A special daily allowable, granted by Commission action, which will allow
	underage to be carried forward.
0*	Used prior to 7-1-92.
•	Osca prior to 7-1-52.
L	Used prior to 7-1-92.
U	Used prior to 7-1-92.
0\$	Temporarily abandoned well with 14(b)(2)
	exception or inactive side of multiple
	completion.
#	Allowables are set at capacity times
	calendar days.
01	Injection well.
_	
С	Well allowed to cycle gas under special
	order (Form G-9 required).
Х	Allowable assigned to wells in fields with
	suspended allocation formula (100%
	AOF), salvage fields and storage fields.

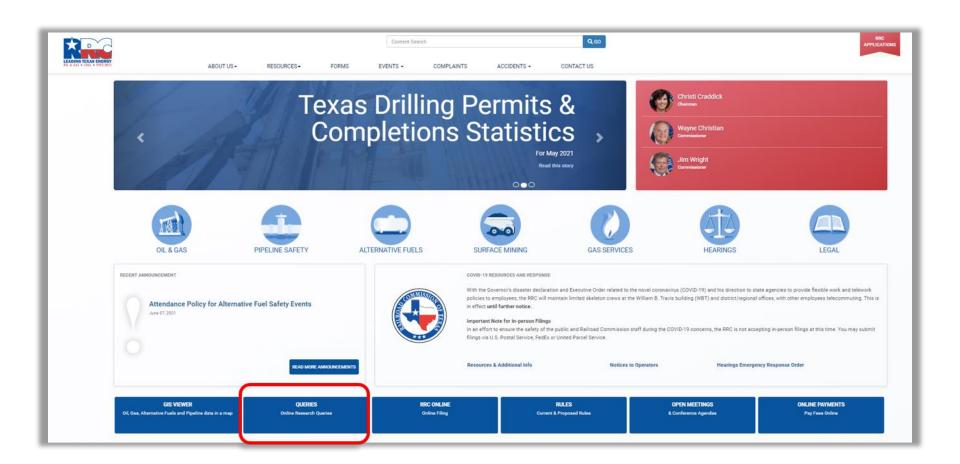
Online Research Queries



The Online research queries allow external users to search for a variety of data available in reference to oil and gas wells in the state of Texas.

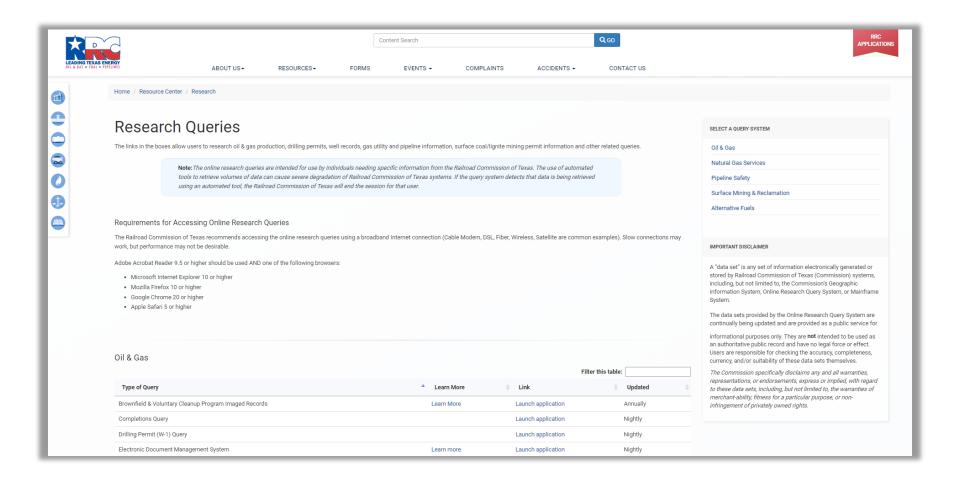
Accessing the Research Queries





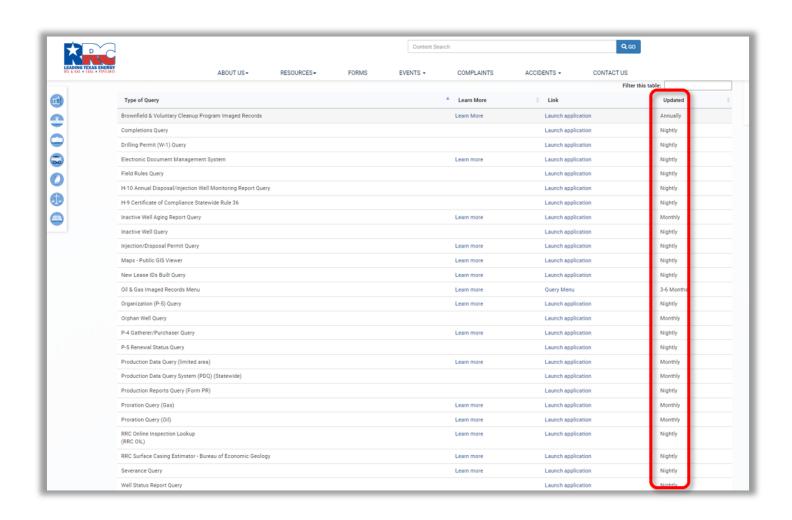
Online Research Query Home





Available Research Queries





Completions Query Overview



The Completions Query is used to find Completion Packages that were filed online. Using this query allows you to view all the forms that were filed with the packet.

Launch Completions Query

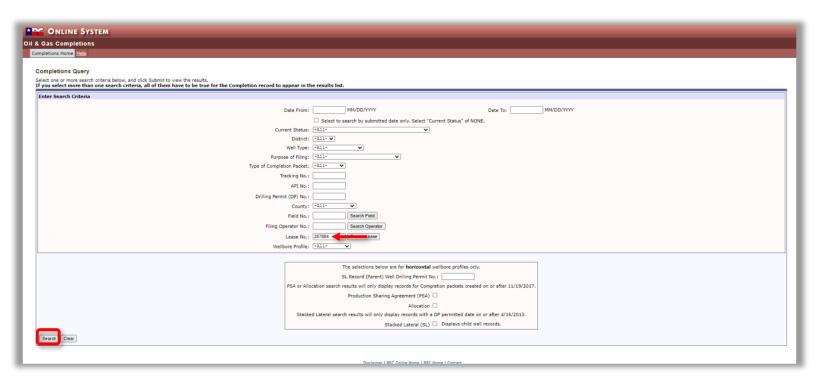


Oil & Gas			
		Filter this	table:
Type of Query	Learn More	♦ Link	Updated
Brownfield & Voluntary Cleanup Program Imaged Records	Learn More	Launch application	Annually
Completions Query		Launch application	Nightly
Drilling Permit (W-1) Query		Launch application	Nightly
Electronic Document Management System	Learn more	Launch application	Nightly
Field Rules Query		Launch application	Nightly
H-10 Annual Disposal/Injection Well Monitoring Report Query		Launch application	Nightly
H-9 Certificate of Compliance Statewide Rule 36		Launch application	Nightly
Inactive Well Aging Report Query	Learn more	Launch application	Monthly
Inactive Well Query		Launch application	Nightly
Injection/Disposal Permit Query	Learn more	Launch application	Nightly
Maps - Public GIS Viewer	Learn more	Launch application	Nightly
New Lease IDs Built Query	Learn more	Launch application	Nightly
Oil & Gas Imaged Records Menu	Learn more	Query Menu	3-6 Months
Organization (P-5) Query	Learn more	Launch application	Nightly
Orphan Well Query		Launch application	Monthly
P-4 Gatherer/Purchaser Query	Learn more	Launch application	Nightly
P-5 Renewal Status Query		Launch application	Nightly
Production Data Query (limited area)	Learn more	Launch application	Monthly

Completions Query Search Criteria







G-1 Completion Query Results






Disclaimer | RRC Online Home | RRC Home | Contact ONLINE SYSTEM Oil & Gas Completions Completions Home Help Form Summary Status: Approved (01/23/2020) Tracking No.: 213789 Operator Name: APACHE CORPORATION (027200) Type Of Completion: New Wel Field Name: ALPINE HIGH (CONS) Lease Name: BLACKFOOT STATE UNIT Purpose Of Filing: Initial Potential For chemical information after RRC District No.: 08 Well Type: Producing February 1, 2012 enter the API Number on the <u>FracFocus</u> <u>Chemical Disclosure Registry</u>. RRC Gas ID or Oil Lease No.: 287884 County: REEVES Well No.: 201AH Wellbore Profile: HORIZONTAL API No.: 42-389-37501 Drilling Permit No: 843766 SL Record (Parent) Well Drilling Permit No.: 831754 Field No.: 01942500 Horizontal Depth Severance (feet): Submitted: (09/11/2019) Form/Attachment Certified P-4 Data Certified View G-5 Certified View GAU LETTER View W-15 View View W-15 P-12 View View P-16 View Directional Survey - MWD View View Directional Survey - MWD View View <u>View</u> RRC Staff 2019-12-02 13:30:30.184]: EDL=4450 feet, max acres=200, ALPINE HIGH (CONS) oil or gas well; ke points: 11600-16055 feet;

Form G-1





Field Rules Query Overview

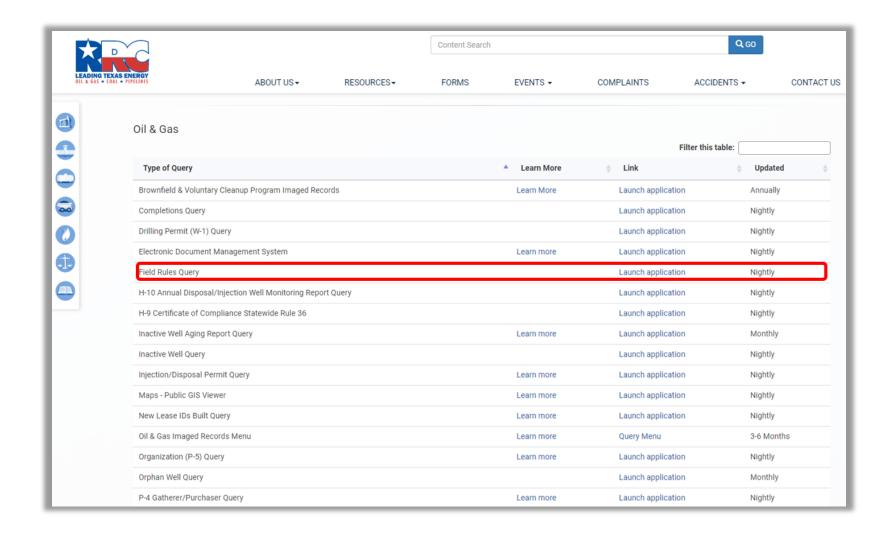


The Field Rules Query allows you to see the latest rules for a regulatory field by using the following search criteria:

- Field Name
- Field Number

Launch Field Rules Query





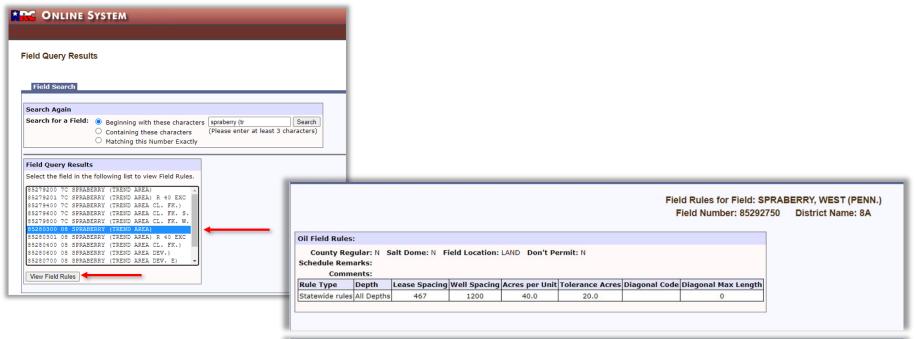
Field Rules Query / Criteria



O MINIME	YSTEM			
			_	
Field Search				
Field Search			×	-
Field Search				
	Beginning with these characters	spraberry (tr	Search	
Field Search	Beginning with these characters Containing these characters	spraberry (tr (Please enter at lea		

Field Query Results

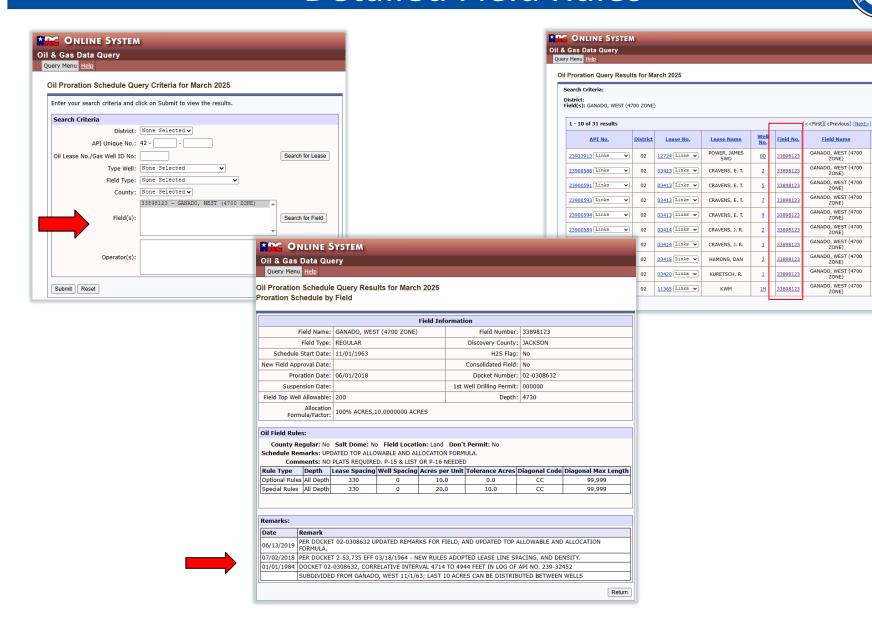






Detailed Field Rules





P-4 Query Overview



		Filter this table:		
Type of Query	▲ Learn More		Updated	
Brownfield & Voluntary Cleanup Program Imaged Records	Learn More	Launch application	Annually	
Completions Query		Launch application	Nightly	
Drilling Permit (W-1) Query		Launch application	Nightly	
Electronic Document Management System	Learn more	Launch application	Nightly	
Field Rules Query		Launch application	Nightly	
H-10 Annual Disposal/Injection Well Monitoring Report Query		Launch application	Nightly	
H-9 Certificate of Compliance Statewide Rule 36		Launch application	Nightly	
Inactive Well Aging Report Query	Learn more	Launch application	Monthly	
Inactive Well Query		Launch application	Nightly	
Injection/Disposal Permit Query	Learn more	Launch application	Nightly	
Maps - Public GIS Viewer	Learn more	Launch application	Nightly	
New Lease IDs Built Query	Learn more	Launch application	Nightly	
Oil & Gas Imaged Records Menu	Learn more	Query Menu	3-6 Months	
Organization (P-5) Query	Learn more	Launch application	Nightly	
Orphan Well Query		Launch application	Monthly	
P-4 Gatherer/Purchaser Query	Learn more	Launch application	Nightly	
P-5 Renewal Status Query		Launch application	Nightly	
Production Data Query (limited area)	Learn more	Launch application	Monthly	

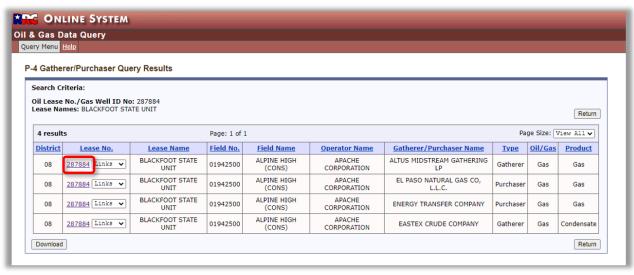
P-4 Query Search Criteria

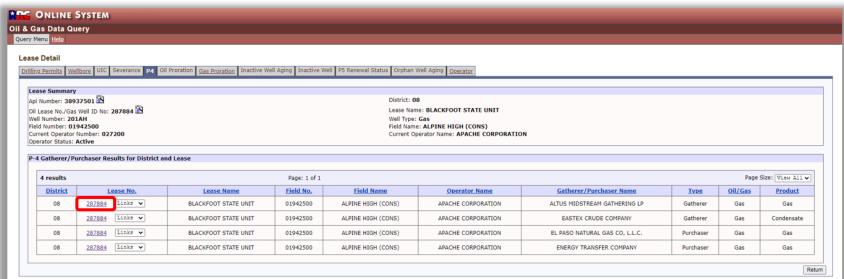


ery Menu Help			
4 Gatherer/Purchaser Qu	uery		
nter your search criteria and c	lick on Submit to view the r	esults.	
Search Criteria			
	Oil Wells O Gas Wells	Both	
Oil Lease No./Gas Well ID No:	287884	•	Search for Lease
Field(s):		* Y	Search for Field
Operator(s):		*	Search for Operator
Gatherer/Purchaser:	○ Gatherer ○ Purchase	r Both	
Gatherer/Purchaser (P-5) Number:			
Gatherer Product:	None Selected 🗸		

P-4 Query Results

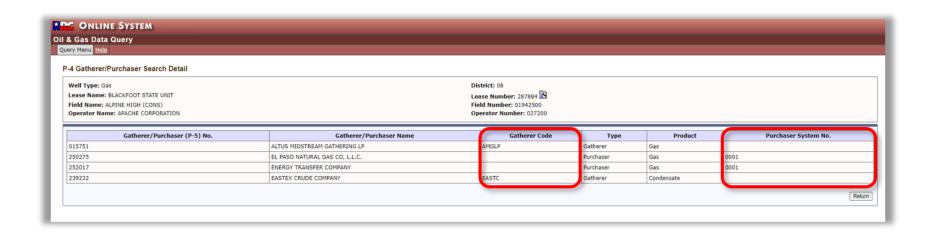






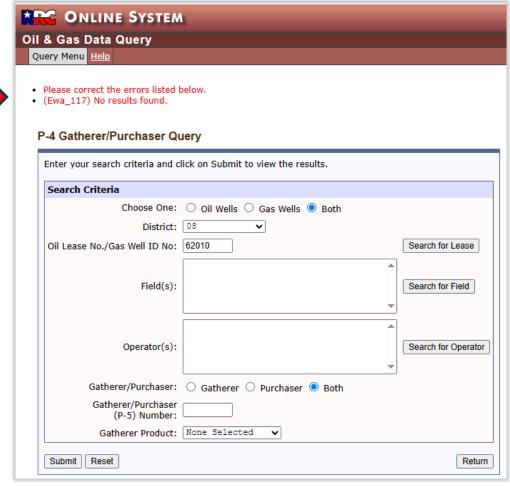
P-4 Search Detail





P-4 with No Gatherer / Purchaser







Proration Query (Gas) Overview



The Gas Proration Query provides a way to search for proration data for gas wells by using the following search criteria:

- District
- API Number
- Gas Well ID Number
- Well Type
- Field Type
- Field
- Operator

Proration Query Overview



Oil & Gas			
			Filter this table:
Type of Query	Learn More		Updated
Brownfield & Voluntary Cleanup Program Imaged Records	Learn More	Launch application	Annually
Completions Query		Launch application	Nightly
Drilling Permit (W-1) Query		Launch application	Nightly
Electronic Document Management System	Learn more	Launch application	Nightly
Field Rules Query		Launch application	Nightly
H-10 Annual Disposal/Injection Well Monitoring Report Query		Launch application	Nightly
H-9 Certificate of Compliance Statewide Rule 36		Launch application	Nightly
Inactive Well Aging Report Query	Learn more	Launch application	Monthly
Inactive Well Query		Launch application	Nightly
Injection/Disposal Permit Query	Learn more	Launch application	Nightly
Maps - Public GIS Viewer	Learn more	Launch application	Nightly
New Lease IDs Built Query	Learn more	Launch application	Nightly
Oil & Gas Imaged Records Menu	Learn more	Query Menu	3-6 Months
Organization (P-5) Query	Learn more	Launch application	Nightly
Orphan Well Query		Launch application	Monthly
P-4 Gatherer/Purchaser Query	Learn more	Launch application	Nightly
P-5 Renewal Status Query		Launch application	Nightly
Production Data Query (limited area)	Learn more	Launch application	Monthly
Production Data Query System (PDQ) (Statewide)		Launch application	Monthly
Production Reports Query (Form PR)		Launch application	Nightly
Proration Query (Gas)	Learn more	Launch application	Monthly
Proration Query (Oil)	Learn more	Launch application	Monthly

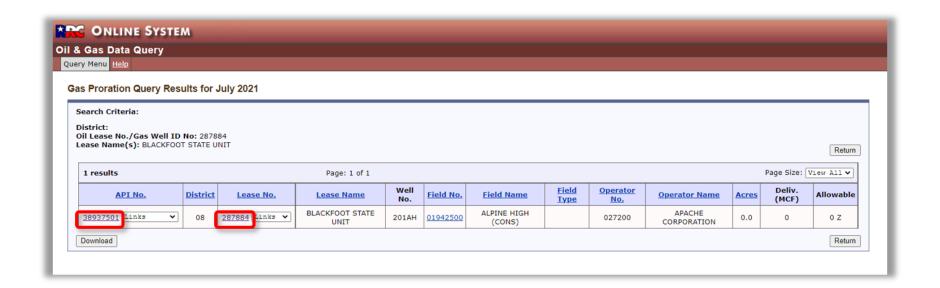
Gas Query Search Criteria



CONLINE SYSTEM & Gas Data Query ery Menu Help			
	uery Criteria for July 2021		
Enter your search criteria and c	lick on Submit to view the results.		
Search Criteria			
District:	None Selected V		
API Unique No.:	42		
Oil Lease No./Gas Well ID No:	287884		Search for Lease
Type Well:	None Selected 🗸		
Field Type:	None Selected 🗸		
Field(s):		^	Search for Field
Field(s):		~	Search for Field
0		^	Canach for Once-to-
Operator(s):		~	Search for Operator
Submit Reset			Return

Gas Proration Query Results





Lease Detail – Gas Proration Query





Detailed – Gas Proration Query



Detail Information	
ype Well:	NOT ELIGIBLE FOR ALLOWABLE
Capability:	0
Special Daily Amount:	0
Special Allowable Code:	
(2 Special Flag:	No
Deliverability (MCF):	0
Calculated Deliverability Potential:	0
Shut-In Pressure:	0
Bottom Hole Pressure:	0
lock Pressure:	0
Gas Grav:	0.769
Cond Grav:	54.0
GOR:	19
Acre Feet:	0.0
Acres:	.0000
G-1 Test:	07/16/2019
G-1 Test Gas:	9537
4(B)(2) Flag:	N N
4(B)(2) Code:	No 14(B)(2) extension has been granted
4(B)(2) Date:	110 14(b)(2) extension has been granted
iorm Lack:	G-1
exception to G10 Test:	Regular G-10 Test Required
exception to BHP Test:	No Exception
exception to SIP Test:	No Exception
xecption to our rese.	THE EXCEPTION
G10 Test Information	
ype:	Retest
est Date:	12/26/2024
ffective Date:	02/02/2025
Gas MCF:	0
Condensate BBLS:	0.0
Vater BBLS:	0
Shut-In Well Head Pressure:	0
Gas Gravity:	.000
Condensate Gravity:	0.0
flowing Pressure:	0
Notioning Pressure: Bottom Hole Pressure:	0
-	
Bottom Hole Pressure:	0

Gas Results for District & Lease





Gas Proration Schedule by Field



ONLINE SYSTEM

Oil & Gas Data Query

Query Menu Help

Gas Proration Schedule Query Results for July 2021 Proration Schedule by Field

Field Information					
Field Name:	ALPINE HIGH (CONS)	Field Number:	01942500		
Field Type:		Discovery County:	REEVES		
Schedule Start Date:	05/21/2016	H2S Flag:	No		
New Field Approval Date:	02/14/2017	Consolidated Field:	No		
Proration Date:		Docket Number:	08-0306954		
Suspension Date:		1st Well Drilling Permit:	000000		
Number of Comingled Wells:	0	Depth:	12000		
Allocation Formula/Factor:	0%000000				

Gas Field Rules:

County Regular: No Salt Dome: No Field Location: Land Don't Permit: No

Schedule Remarks: REQUIREMENTS OF COMMISSION PROCEDURES.

Comments: P15/P16/ACRE LIST/LEASE PLAT OR PRORATION PLAT

Rule Type	Depth	Lease Spacing	Well Spacing	Acres per Unit	Tolerance Acres	Diagonal Code	Diagonal Max Length
Special Rules	All Depth	330	0	40.0	4.0		0

Remarks:

Date	Remark
	PER DOCKET 08-0306954 DATED 06/04/19 THE CORRELATIVE INTERVAL REMAINS 10,425 FT TO 12,245 FT. ALL WELLS COMPLETED WITH A GAS-OIL RATIO OF 3000 STANDARD CUBIC FT PER BARREL AND ABOVE IN THE ALPINE HIGH (CONS) FIELD ARE PERMANENTLY CLASSIFIED AS GAS WELLS WITHOUT NEED OF FURTHER ADMINISTRATIVE REVIEW EFFECTIVE THE DATE OF INITIAL COMPLETION (PROVIDED THE GOR WAS DETERMINED BY STABILIZED WELL TEST CONDUCTED WITHIN 180 DAYS OF WELL COMPLETION AND IN ACCORDANCE WITH THE GOR DETERMINATION REQUIREMENTS OF COMMISSION PROCEDURES.
10/16/2018	PER DOCKET 08-0312263, TEMPORARY FIELD RULES MADE PERMANENT.
	PER DOCKET 08-0302080, TEMPORARY RULES ADOPTED ALLOCATION FORMULA, 2 PART ALLOCATION FORMULA SUSPENDED, SPACING, DENSITY CORRELATIVE INTERVAL FROM 10,425 TO 12,245 FEET, SPECIAL HORZ. RULES, P15/P16/ACRE LIST/ LEASE PLAT OR PRORATION PLAT EFF 02/14/2017
02/15/2017	DKT 08-0302080, 14FEB2017, CORRELATIVE INTERVAL FROM 10425

Return

Well Status Reports



- Survey Requirements
- Due Dates
- Well Status Report Query
- EDI Filing
- Historical Data

G-10 – Survey Requirements



- Survey SWR-28
 - Survey is due semi-annually or annually
 - Based on field rules and surface commingling (P-17)
 - Wells exempt from surveys*
 - Deliverability less than or equal to 100 MCF/ Day
 - Deliverability greater than 100 MCF/ Day but less than or equal to 250 MCF/Day, no special field rules.

W-10 – Survey Requirements



 SWR 53 – Annual Well Tests and Well Status Reports Required

- One well oil leases do not require annual survey
- Oil leases with more than one well, are required to file annually
- If the lease is associated with surface commingling permit (P-17), semi-annual filings are required.

Due Dates





Home General Help About

Welcome to the RRC Online System

Main Application

- Account Administration
- Production Reports
- . Drilling Permits (W-1)
- P-4 Change of Gatherer/Purchaser

Well Status Report (G10/W10)

- Digital Well Log Submission
- Well Plugging

Internal Applications

· Remittance Mgmt System

New password rules are now in effect for Internal RRC users:

Passwords will expire after 90 days.

Three grace logins are allowed after password expiration.

After a password is changed, it may not be changed again for 24 hours. A message will display above when your password is about to expire.

New passwords must meet the following requirements:

- 1) Have a minimum length of 8 characters.
- 2) Have at least one upper or lower case letter AND

Have at least one numeric (0-9) OR special character (For example: !, \$, #, %)

ONLINE SYSTEM

G-10/W-10 Well Status Reports

G-10/W-10 Home Internal Menu Help

Filing W-10 - Oil Well Status Report

Filing Operator: HILCORP ENERGY COMPANY (386310)

File W-10 Oil Well Status Report

Work in Progress W-10 Oil Well Status Report Query

W-10 Oil Well Status Report Query

Processed W-10 Well Status Report Query

EDI Upload W-10 Oil Well Status Reports

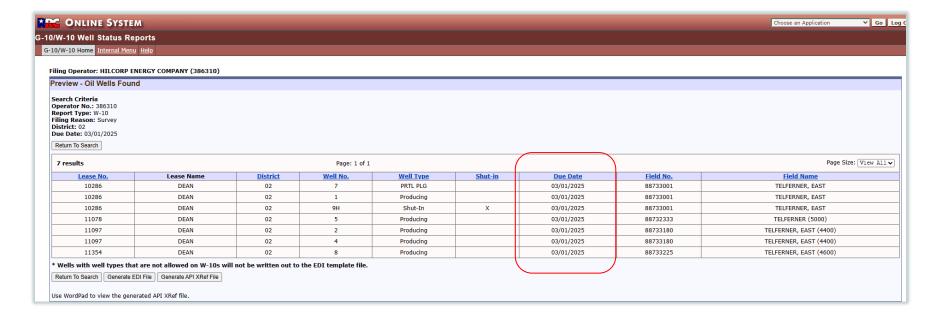
Query Rejected EDI W-10 Oil Well Status Reports

Select Filing Operator

Due Dated - Continued

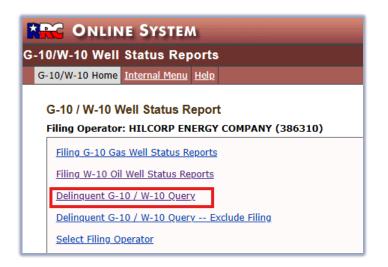


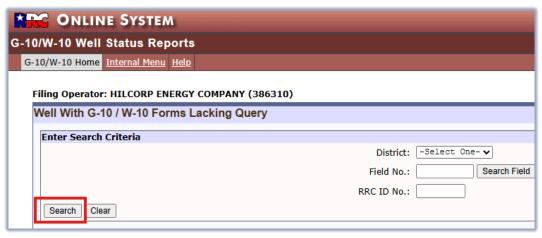


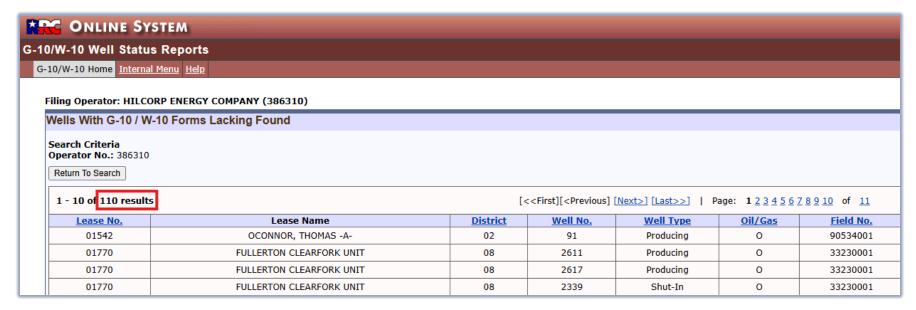


G-10/W-10 - Past Due









Well Status Report Query



The Well Status Report Query provides a way to view any G-10 or W-10 *filed online* using the following search criteria:

- Well Process Status/Report Submission Status
- Report Type
- Reason For Filing
- Submitted from/to
- District
- Oil Lease No./Gas Well ID
- Field Number
- Operator Number
- Tracking Number

Launch Well Status Report Query



			Filter this table:
Type of Query	Learn more	‡ Link	Updated
rownfield & Voluntary Cleanup Program Imaged Records	Learn more	Launch application	Annually
Completions Query		Launch application	Nightly
Orilling Permit (W-1) Query		Launch application	Nightly
Electronic Document Management System	Learn more	Launch application	Nightly
Field Rules Query		Launch application	Nightly
Flare/Vent Exceptions (Statewide Rule 32) Query	Learn more	Launch application	Nightly
4-10 Annual Disposal/Injection Well Monitoring Report Query		Launch application	Nightly
4-9 Certificate of Compliance Statewide Rule 36		Launch application	Nightly
nactive Well Aging Report Query	Learn more	Launch application	Monthly
nactive Well Query		Launch application	Nightly
njection/Disposal Permit Query	Learn more	Launch application	Nightly
faps - Public GIS Viewer	Learn more	Launch application	Nightly
New Lease IDs Built Query	Learn more	Launch application	Nightly
Dil & Gas Imaged Records Menu	Learn more	Query Menu	3-6 Month
Organization (P-5) Query	Learn more	Launch application	Nightly
rphan Well Query		Launch application	Monthly
P-4 Gatherer/Purchaser Query	Learn more	Launch application	Nightly
-5 Renewal Status Query		Launch application	Nightly
roduction Data Query (limited area)	Learn more	Launch application	Monthly
Production Data Query System (PDQ) (Statewide)		Launch application	Monthly
Production Reports Query (Form PR)		Launch application	Nightly
Proration Query (Gas)	Learn more	Launch application	Monthly
Proration Query (Oil)	Learn more	Launch application	Monthly
RC Online Inspection Lookup RRC OIL)	Learn more	Launch application	Nightly
IRC Surface Casing Estimator - Bureau of Economic Geology	Learn more	Launch application	Nightly
everance Query	Learn more	Launch application	Nightly
l'ell Status Report Query		Launch application	Nightly
/ellbore Query	Learn more	Launch application	Nightly

Individual Well Status Reports

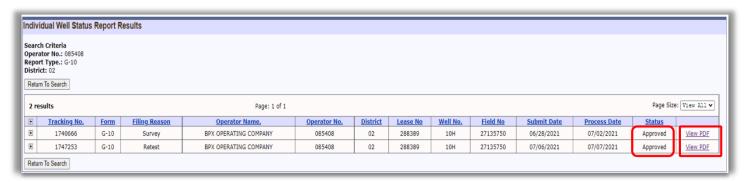


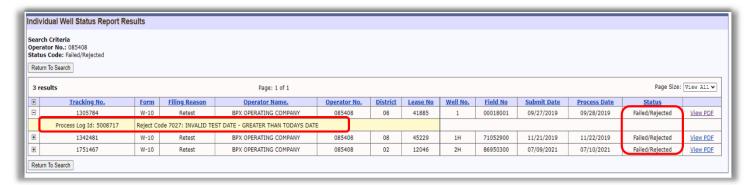
G-10/W-10 Home Help
Well Status Report Query
G10/W10 Well Status
Individual Well Status Reports Report Summary Status

Searching District and Operator



W	/eil Status Report Query
In	ndividual Well Status Reports
E	Enter Search Criteria
Ш	Well Process Status:
	Report Type: Select One-V
	Reason For Filing: —Select One- V
	Submitted From: MM//DD/YYYY
	To:MM/DD/YYYY
	District: -Select One-v
	Oil LeaseNo./Gas Well ID No.: Search Lease
	Field No.: Search Field
	Operator No.: Search Operator
	Tracking No.:
	Search Clear
Ľ	'





Report Summary Status





Well Status Report Query Search



Report Summary Status Enter Search Criteria	
Fisher Conside Criticalia	
Effer Search Criteria	
Report Submission Status: -Select One-	
Report Type: -select One- V	
Reason For Filing: -Select One- v	
Submitted From: MM/DD/YYYY	
To: MM/DD/YYYY District: -Select One- v	
Oil LeaseNo./Gas Well ID No.: Search Lease	
Field No.: Search Field	
Operator No.: Search Operator	
Tracking No.:	
Search Clear	

Well Status Report Results









Summary Well Status Report Results Click on the 'View PDF' button to view the Gas Well Status Report. Search Criteria Status Code: Failed/Rejected Return To Search 1 - 10 of 212 results [<<First][<Previous] [Next>] [Last>>] | Page: 1 2 3 4 5 6 7 8 9 10 of 22 Page Size: 10 Tracking No. 1 **Operator No. Due Date Submit Date** 1470031 W-10 Survey BRANDER, SAM H. 088618 01 02/01/2020 06/15/2020 Failed/Rejected View PDF 1470023 088618 02/01/2020 06/15/2020 Failed/Rejected Survey View PDF 1469852 W-10 KLAEGER OPERATING COMPANY ILLIC 469908 07/01/2020 06/14/2020 Failed/Rejected View PDF Survey 01

EDI Filing





File W-10 Oil Well Status Report

Work in Progress W-10 Oil Well Status Report Query

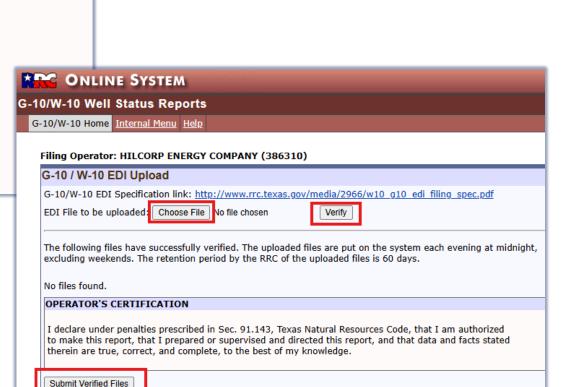
W-10 Oil Well Status Report Query

Processed W-10 Well Status Report Query

EDI Upload W-10 Oil Well Status Reports

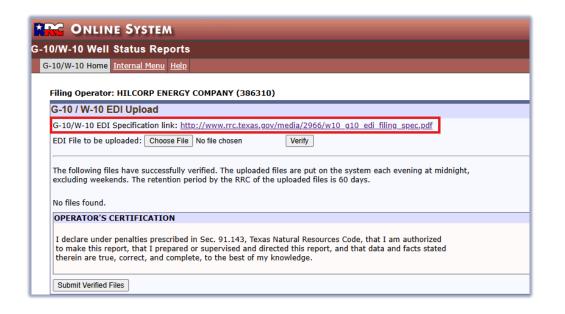
Query Rejected EDI W-10 Oil Well Status Reports

Select Filing Operator



EDI Filing - Continued







(W-10/G-10) OIL/GAS WELL STATUS REPORT

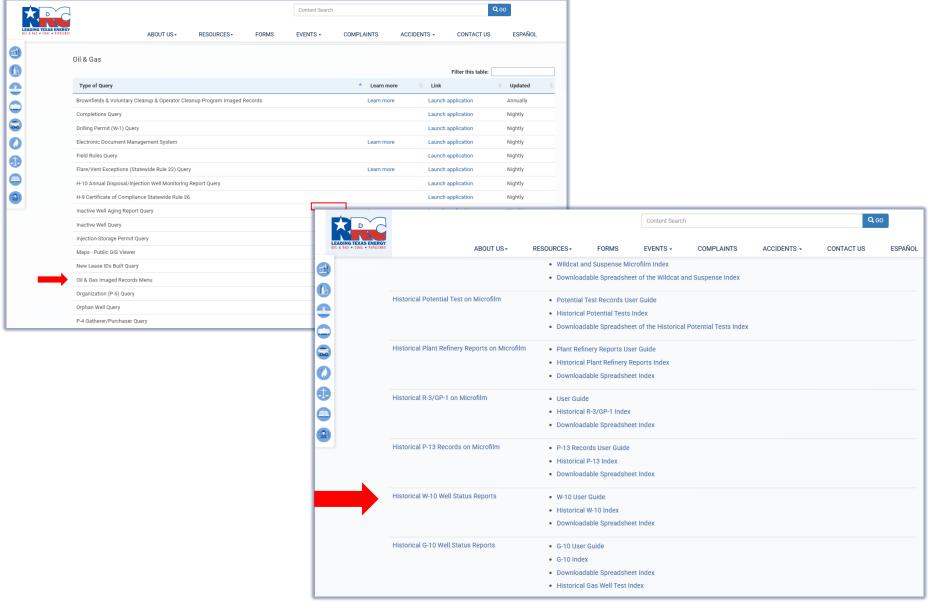
ELECTRONIC FILING REQUIREMENTS

AUGUST 1, 2013

VERSION 1.1

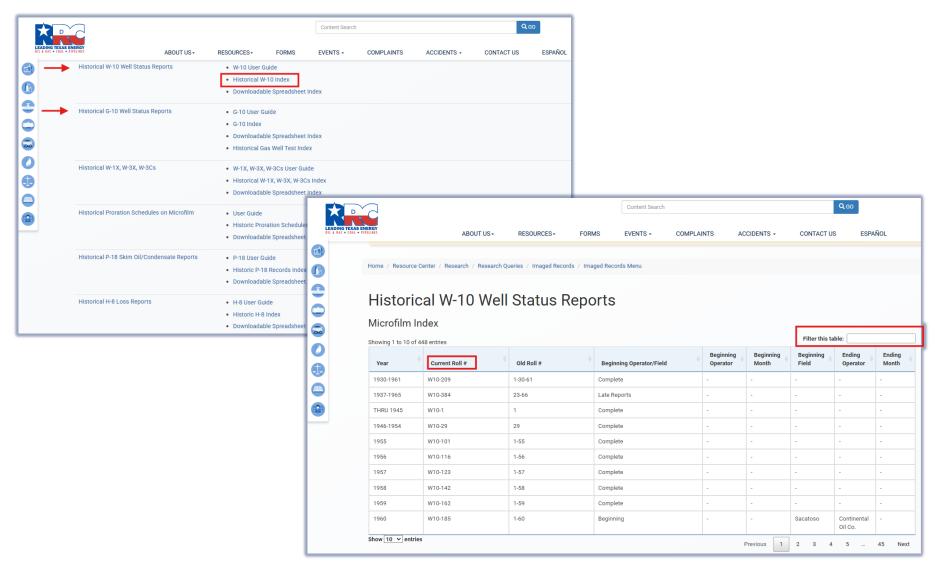
Historical G-10 / W-10





Historical G-10 / W-10 - Continued

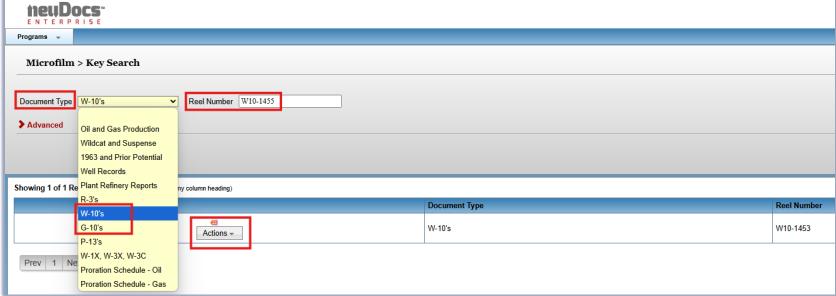




Historical G-10 / W-10 - Continued







Severance Query



The Severance Query provides a way to search for wells on severed leases by using the following search criteria:

- Oil Wells, Gas Wells or Both
- District
- Oil Lease Number or Gas Well ID Number
- Field
- Operator
- Issued by (RRC Oil and Gas section)
- Severance Reason
- Certified Letter Date
- Severance Category
- Current, Historical or Both

Launch Severance Query



		Filter this table:	
Type of Query	 Learn More 	Link	Updated
Brownfield & Voluntary Cleanup Program Imaged Records	Learn More	Launch application	Annually
Completions Query		Launch application	Nightly
Drilling Permit (W-1) Query		Launch application	Nightly
Electronic Document Management System	Learn more	Launch application	Nightly
Field Rules Query		Launch application	Nightly
H-10 Annual Disposal/Injection Well Monitoring Report Query		Launch application	Nightly
H-9 Certificate of Compliance Statewide Rule 36		Launch application	Nightly
Inactive Well Aging Report Query	Learn more	Launch application	Monthly
Inactive Well Query		Launch application	Nightly
Injection/Disposal Permit Query	Learn more	Launch application	Nightly
Maps - Public GIS Viewer	Learn more	Launch application	Nightly
New Lease IDs Built Query	Learn more	Launch application	Nightly
Oil & Gas Imaged Records Menu	Learn more	Query Menu	3-6 Months
Organization (P-5) Query	Learn more	Launch application	Nightly
Orphan Well Query		Launch application	Monthly
P-4 Gatherer/Purchaser Query	Learn more	Launch application	Nightly
P-5 Renewal Status Query		Launch application	Nightly
Production Data Query (limited area)	Learn more	Launch application	Monthly
Production Data Query System (PDQ) (Statewide)		Launch application	Monthly
Production Reports Query (Form PR)		Launch application	Nightly
Proration Query (Gas)	Learn more	Launch application	Monthly
Proration Query (Oil)	Learn more	Launch application	Monthly
RRC Online Inspection Lookup (RRC OIL)	Learn more	Launch application	Nightly
RRC Surface Casing Estimator - Bureau of Economic Geology	Learn more	Launch application	Nightly
Severance Query	Learn more	Launch application	Nightly

Severance Query



erance Query Criteria		Severance Reconnect Process
er your search criteria and click on Submit to view the resul	ts.	
earch Criteria		
Choose One:	Oil Wells O Gas Wells Both	
District:	None Selected ▼	
Oil Lease No./Gas Well ID No:		Search for Lease
Field(s):		Search for Field
	,	,
Operator(s):		Search for Operator
	,	
Severance/Seal Cert. Ltr. Issued By:	None Selected V	
Severance/Seal Cert. Ltr. Reason:	None Selected V	
Certified Letter Date:	Between And	(MM/DD/YYYY)
Severance/Seal		
Letter Date:	Between And	(MM/DD/YYY)
* Severance/Seal Category:	None Selected	V
Choose One:	● Current ○ Historical ○ Both	
Specifying "Outstanding All" will provide a list of all larger	n which and as many outstanding issues switte	For more information on what constitutes an outstanding issue, please see the help text).
openiying Constanting Air will provide a list of all leases of	in which one or more dutstanding issues exists. (ror more information on what constitutes an outstanding issue, please see the help text).

Search for Operator



r		
584487	Search	
Beginning with these characters Containing these characters Matching these characters exactly		Search
	Operator Selection	
XAS OIL	584487 - MORE TEXAS OIL	<u> </u>
~		-
	Beginning with these characters Containing these characters Matching these characters exactly	Beginning with these characters Containing these characters Matching these characters exactly Operator Selection

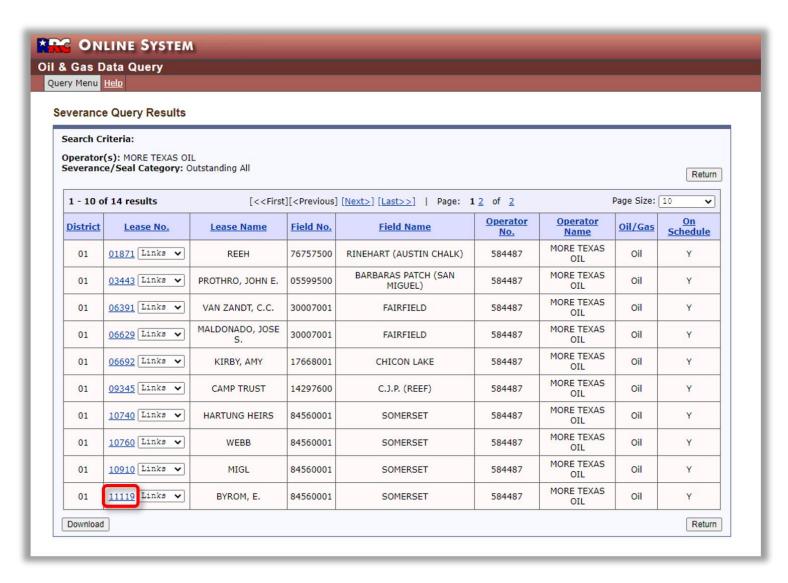
Severance Query Criteria



erance Query Criteria		Severance Reco	onnect Process
er your search criteria and click on Submit to view the resul	s.		
arch Criteria			
Choose One:	Oil Wells O Gas Wells Both		
District:	None Selected V		
Oil Lease No./Gas Well ID No:			Search for Lease
Field(s):			Search for Field
	_		
	584487 - MORE TEXAS OIL		
Operator(s):			Search for Operator
	_		
Severance/Seal Cert. Ltr. Issued By:	None Selected		
Severance/Seal Cert. Ltr. Reason:	None Selected		
Cert. Ltr. Reason: Certified Letter Date:	Between And	(MM/DD/YYYY)	
Severance/Seal			
Letter Date:	Between And	(MM/DD/YYYY)	
* Severance/Seal Category:	Outstanding All	v	
	Current Historical Both		
Specifying "Outstanding All" will provide a list of all leases o	n which one or more outstanding issues exists. (For	more information on what constitut	es an outstanding issue, please see the help text).
Specifying "All (Outstanding and Resolved)" will provide a li	t of all leases on which an issue ever existed, rena	dless of its current status.	

Severance Query Results





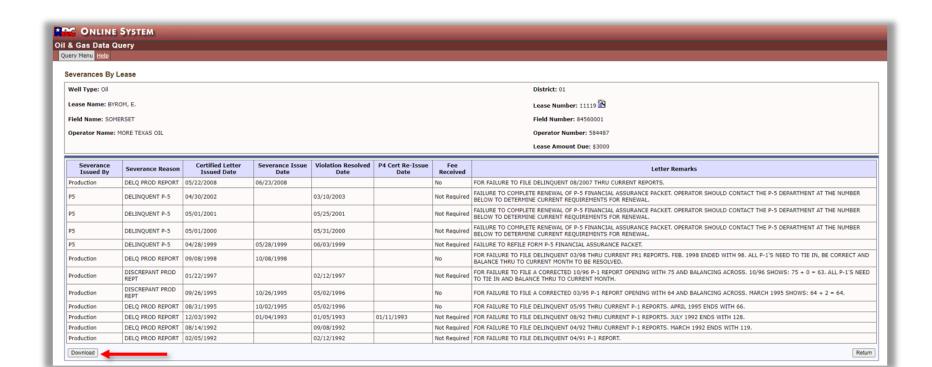
Lease Detail – Severance Query





Severances By Lease





Severance



- P-4 will not be reissued unless the \$750 severance fee is paid
- If severed, It is unlawful for the operator to
 - use a well for production
 - injection or disposal
 - or for a gatherer to transport oil or gas from the lease
- The Commission may impose an administrative penalty of up to \$10,000 for each violation.

Severance Reconnect Process



Payments may be made in person, by mail or by phone

- 512-463-6882
- Make checks payable to:
 - Railroad Commission of Texas
- Return payment with your severance letter
 - Attention: Central Fee Receipts

Contact Us



For immediate assistance please call the Well Compliance main phone number.

Phone: 512-463-6975

Email: prorationunit@rrc.texas.gov

Website: https://www.rrc.texas.gov/

Address: P.O. Box 12967, Austin, Texas 78711-2967